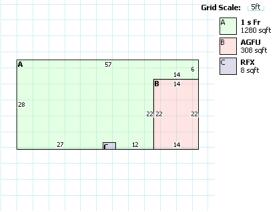
## Defiance County, Ohio - Property Record Card Parcel: J04-0176-A-017-00 Card: 1

GENERAL PARCEL INFORMATION							
Owner	WAGNER SHARON						
Property Address	1712 MAUMEE						
Mailing Address	1712 MAUMEE DR						
	DEFIANCE OH 43512						
Land Use	510 - 1 FAM DWLG LOT						
Deed	DEED VOLUME/PAGE: /						
Legal Description	MILLER-SNYDER SUB LOT 44 PT						





VALUATION						RESIDENTIAL					
		Appraised		Assesse	d	Building Style		S	INGLE FAMILY	Full Baths	1
Land Value		\$10.500.00	)	\$3,680.0	0	Year Built			1958	Half Baths	0
Improvements Va	مىلام	\$66,090.00		\$23,130.0		Stories			1	Basement	NONE
•	alue	. ,	,	. ,	50	Finished Area			1280	Finished Basement Area	0
CAUV Value		\$0.00		\$0.00		First Floor Area 1280			1280	Heating	HEAT
Taxable Value			\$26.810.00			Half Floor Area			0	Cooling	NONE
Net Annual Tax		\$1,146.32		Upper Floor Area 0 E				Exterior Wall	WOOD ALM VINYL		
Net Annual Tax			φ1,140.32			Rooms			6	Attic	NONE
Total Dwelling Va	alue		\$66,100			Bedrooms			3	Number of Fireplace Openings	0
Total Card 001 V			\$66,100			Family Rooms			0	Number of Fireplace Stacks	0
LAND						ADDITIONS				IMPROVEMENTS	
Land Type	Acreage	Depth	Frontage	Depth	Value	Description	Area	Year Built	Value		
F - Front	0.1532	89	75	77	10510	RFX - ROOF EXTENSION	8	0	\$0.00		

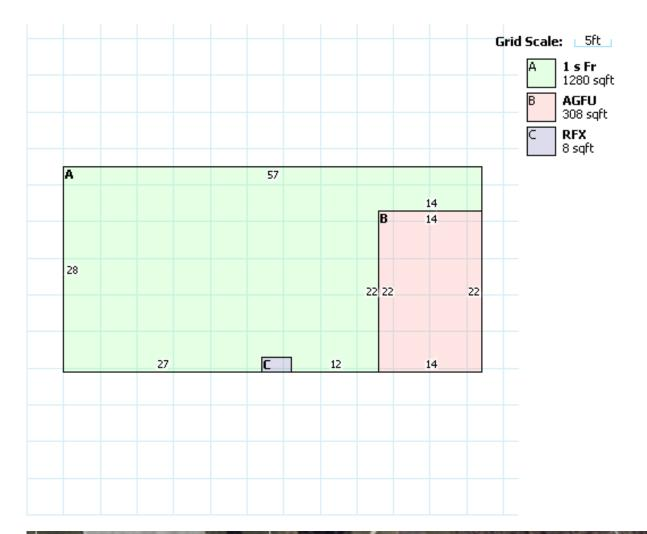
0

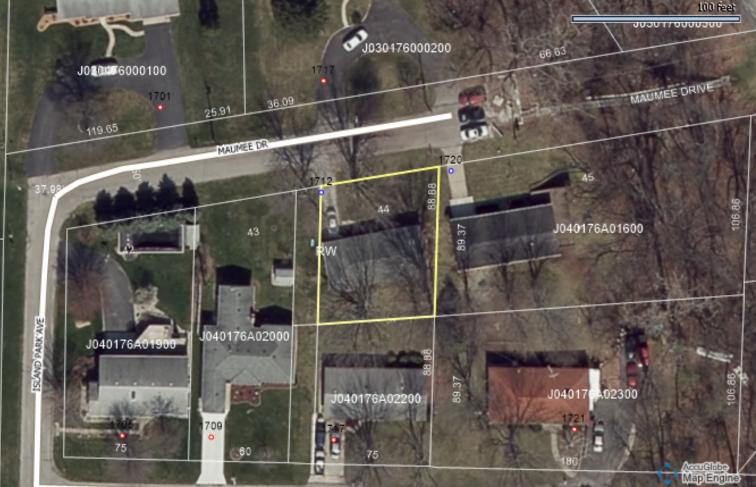
308

\$4,310.00

AGRICULTURAL					SALES				COMMERCIAL
Land Type	Land Usage	Soil Type	Acres	Value	Date 1/1/1992	Buyer WAGNER SHARON	Seller	Price	
					1/1/1992	WAGNEN SHAHON		0	

AGFU - ATACHD GAR





## Defiance County, Ohio - Property Record Card Parcel: J04-0176-A-018-00 Card: 1

GENERAL PARC	EL INFORMATION	
Owner	WAGNER SHARON	
Property Address	MAUMEE	
Mailing Address	1712 MAUMEE DR	
	DEFIANCE OH 43512	
Land Use	500 - VACANT LOT	
Deed	DEED VOLUME/PAGE: /	
Legal Description	MILLER-SNYDER SUB LOT 43 PT E N 1/2	15 FT



VALUATION			
	Appraised	Assessed	
Land Value	\$2,060.00	\$720.00	
Improvements Value	\$0.00	\$0.00	
CAUV Value	\$0.00	\$0.00	
Taxable Value	\$	720.00	
Net Annual Tax	:	\$31.48	

LAND					
Land Type	Acreage	Depth	Frontage	Depth	Value
F - Front	0.0293	85	15	75	2050

AGRICULTURAL					SALES	SALES			
Land Type	Land Usage	Soil Type	Acres	Value	Date 1/1/1992	Buyer WAGNER SHARON	Seller	Price 0	