Erie County, Ohio - Property Record Card Parcel 24-00043.000 Card 1

GENERAL PARCEL INFORMATION

Owner Property Address Mailing Address

ROSSWURM JEAN T 4901 DELEMATRE

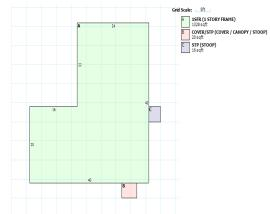
4901 DELAMATRE ROAD

MONROEVILLE, OH 44847

Land Use RESIDENTIAL - 510-SINGLE FAMILY DWELLING

CURRENT DEED VOLUME/PAGE: / Deed Legal Description 7 BERTLING SUB 80'X260' .52A





COMMERCIAL

VALUATION

	Appraised	Assessed
Land Value	\$12,270.00	\$4,290.00
Improvements Value	\$49,010.00	\$17,150.00
CAUV Value	\$0.00	\$0.00
Total Value	\$61,280.00	\$21,440.00
Taxable Value	\$21,440.00	

Net Annual Tax \$932.32

LA	N	D
----	---	---

Land Type Acreage Depth Frontage Depth Value F - FRONT LOT 0.4775 260 80 118 12270

RESIDENTIAL

Building Style	01-SINGLE FAMILY	Full Baths	1
Year Built	1940	Half Baths	0
Stories	1	Basement	None
Finished Area	1328	Finished Basement Area	0
First Floor Area	1328	Heating	Central Heat
Half Floor Area	0	Cooling	Central AC
Upper Floor Area	0	Attic	None
Rooms	7	Number of Fireplace Openings	0
Bedrooms	3	Number of Fireplace Stacks	0
Family Rooms	0		

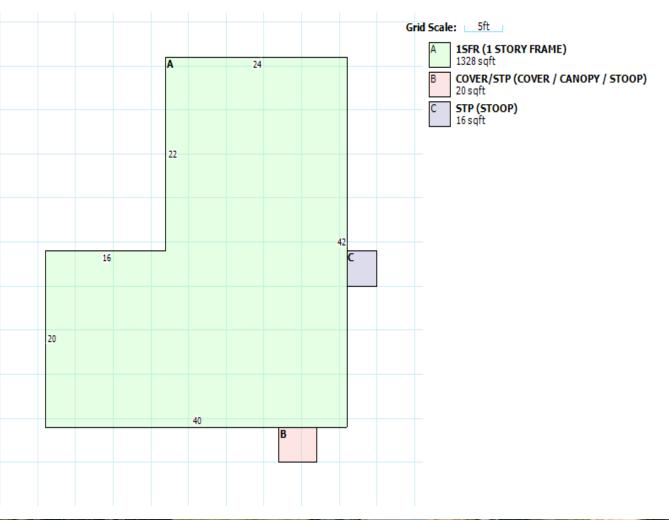
ADDITIONS

Description	Area	Year Built	Value
STP-STOOP	20	1940	528
COVER-COVER / CANOPY	/20	1940	277
STP-STOOP	16	1940	422

IMPROVEMENTS

AGRICULTURAL

SALES			
Date	Buyer	Seller	Price
3/5/2001	ROSSWURM JEAN T	ROSSWURM RO	BERT W JR\$0.00
1/1/1950	ROSSWURM ROBERT W	JRUNKNOWN	\$0.00





Erie County, Ohio - Property Record Card Parcel 24-00043.000 Card 2

GENERAL PARCEL INFORMATION

Owner **Property Address** Mailing Address

ROSSWURM JEAN T 4901 DELEMATRE


4901 DELAMATRE ROAD

MONROEVILLE, OH 44847

Land Use RESIDENTIAL - 510-SINGLE FAMILY DWELLING

Deed CURRENT DEED VOLUME/PAGE: / Legal Description 7 BERTLING SUB 80'X260' .52A

A PACTURE -		48	17
-		E .	
Market Street			
WAL Fred	1	490	1
	Supplied to		
a da la			
		1000	
	E MA	VIII	
9		22	



VALUATION

	Appraised	Assessed
Land Value	\$12,270.00	\$4,290.00
Improvements Value	\$49,010.00	\$17,150.00
CAUV Value	\$0.00	\$0.00
Total Value	\$61,280.00	\$21,440.00
Taxable Value	\$21,4	40.00
Net Annual Tax	\$93	2.32

LAND

Land Type	Acreage	Depth	Frontage	Depth	Value
F - FRONT LOT	0.4775	260	80	118	12270

RESIDENTIAL

Building Style	01-SINGLE FAMILY	Full Baths	1
Year Built	1940	Half Baths	0
Stories	1	Basement	None
Finished Area	1328	Finished Basement Area	0
First Floor Area	1328	Heating	Central Heat
Half Floor Area	0	Cooling	Central AC
Upper Floor Area	0	Attic	None
Rooms	7	Number of Fireplace Openings	0
Bedrooms	3	Number of Fireplace Stacks	0
Family Rooms	0	•	

ADDITIONS

IMPROVEMENTS				
Description	Year Built	Dimensio	n Area	Value
DGARFR-DETCH	1950	20 x 12	240	\$1,840.00

AGRICULTURAL

SALES

COMMERCIAL

Date	Buyer	Seller	Price
3/5/2001	ROSSWURM JEAN T	ROSSWURM ROBE	ERT W JR\$0.00
1/1/1950	ROSSWURM ROBERT W	/ JRUNKNOWN	\$0.00

